

AGENDA SUPPLEMENT (1)

Meeting: Western Area Planning Committee

Place: Council Chamber - County Hall, Bythesea Road, Trowbridge, BA14 8JN

Date: Wednesday 8 May 2024

Time: 3.00 pm

The Agenda for the above meeting was published on Monday 29 April 2024. Additional documents are now available and are attached to this Agenda Supplement.

Please direct any enquiries on this Agenda to Ellen Ghey of Democratic Services, County Hall, Bythesea Road, Trowbridge, direct line 01225 718259 or email ellen.ghey@wiltshire.gov.uk

Press enquiries to Communications on direct lines (01225)713114/713115.

This Agenda and all the documents referred to within it are available on the Council's website at www.wiltshire.gov.uk

Part I (Pages 3 - 46)

DATE OF PUBLICATION: Tuesday 7 May 2024

Presentation Slides





Western Area Planning Committee

8 May 2024

7a) PL/2023/07518- Avonpark Village, Winsley Hill, Winsley, BA2 7FF

Demolition of existing buildings (comprising 85 Care bedrooms), and proposed partial redevelopment and erection of new buildings to provide 71 Extra Care units and associated communal facilities (Use Class C2), parking and landscaping

Recommendation – Approval subject to conditions





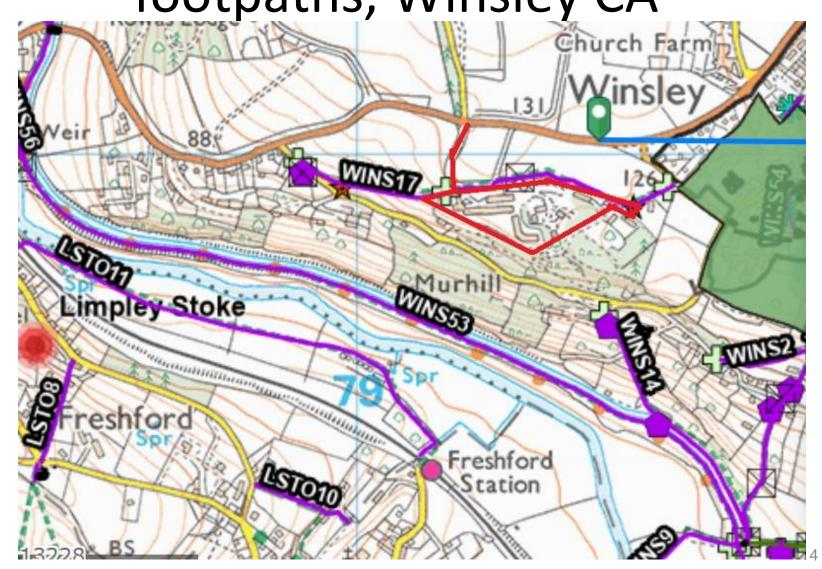
Site Location Plan

Aerial Photography

Site Context/ Constraints - National Landscape/ Green Belt / Bath and Bradford on Avon Bat SAC

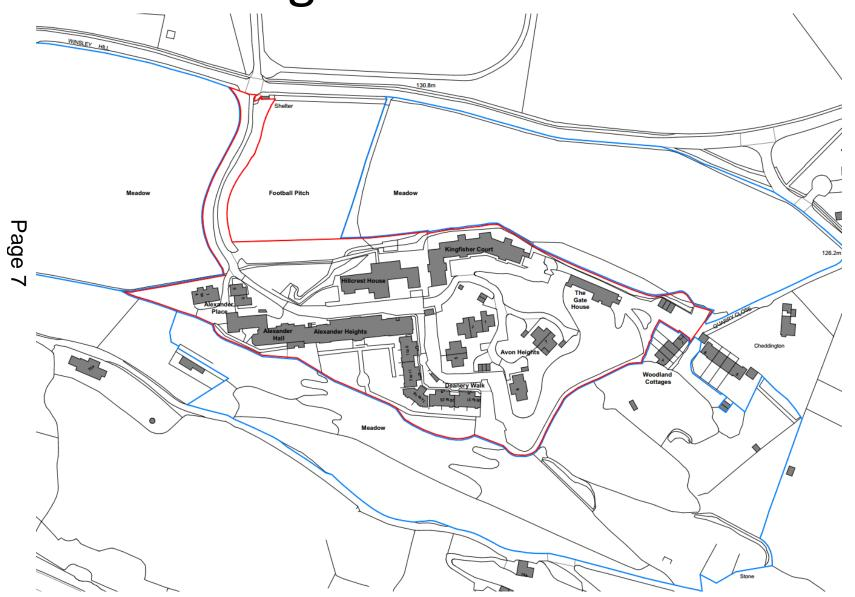


Site Context/ Constraints – Public footpaths, Winsley CA

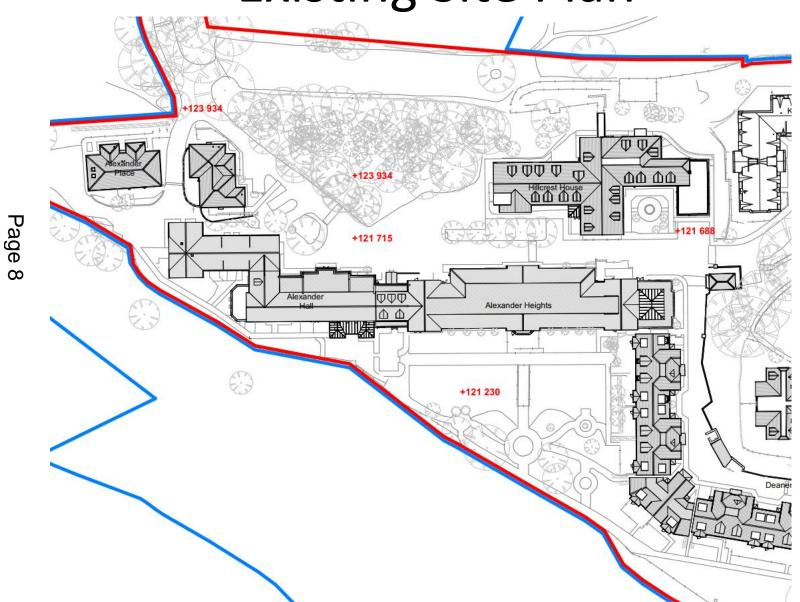


Page 6

Existing Location Plan



Existing Site Plan



Building Heights



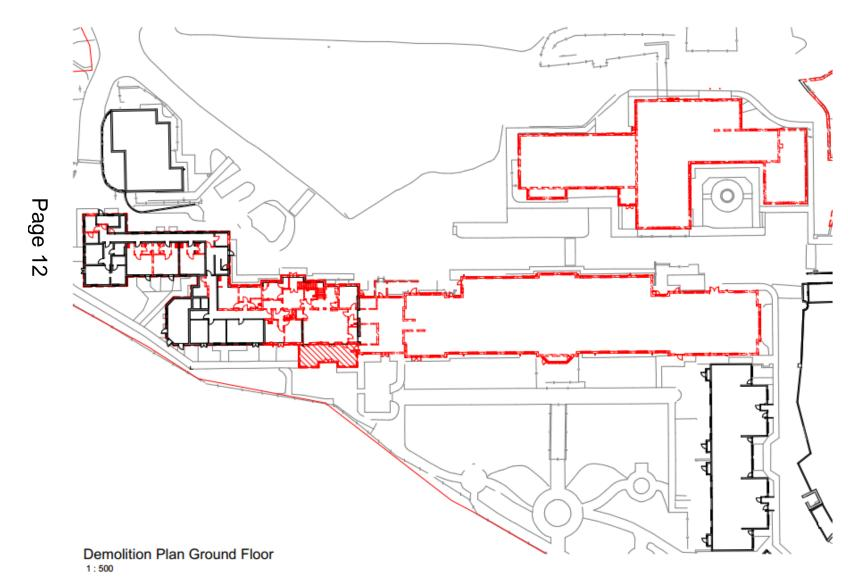
Isometric View – Existing



Isometric View - Proposed



Ground Floor Demolition Plan

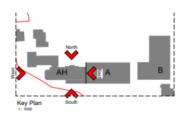


Proposed Site Plan



Proposed Elevations Alexander House





Legend

Two brick course, recon atone banding, pallette RAL 100
Hender finish , RAL 1001
Powder coated nainwater goods, RAL 7024

Provider coated nainwater goods, IAAL 7004 420x420 brick column - Bradgate Multi Cream or simillar Facing brickwork Bradgate Multi Cream or simillar approved Bespoke metak signage

RP-05 Standing seam zinc by Rheinzink or similar approved, colourgraphila grey WD-01 Double glazed, powder coated metal external doors and winds RAL 7024

Alexander Hall - South Elevation





12

Proposed Elevations Block A









Building A - West Elevation



Building A - East Elevation

Proposed Elevations Block B



Building B - South Elevation



THE 21 MS W 0 Q 0 S EX 0 1 W 0 0 1 FX 0 1 W 0 1

Building B - East Elevation

Proposed Sectional North and South Elevations Blocks A and B





Proposed Sectional East and West Elevations Blocks A and B

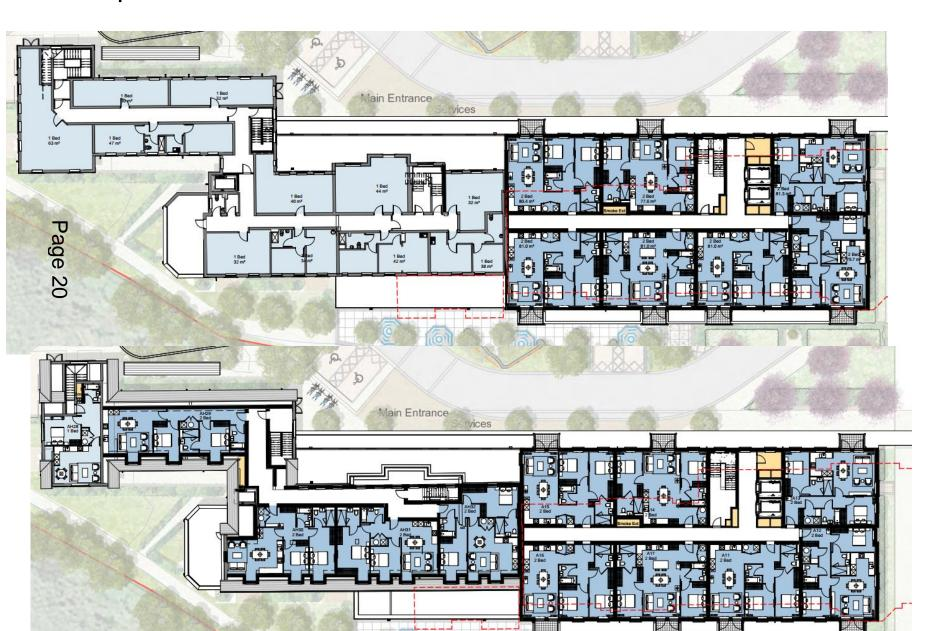




Proposed Ground Floor Alexander House and Block A



Proposed First and Second Floors Alexander House and Block A



Proposed Third and Fourth Floors Alexander House and Block A

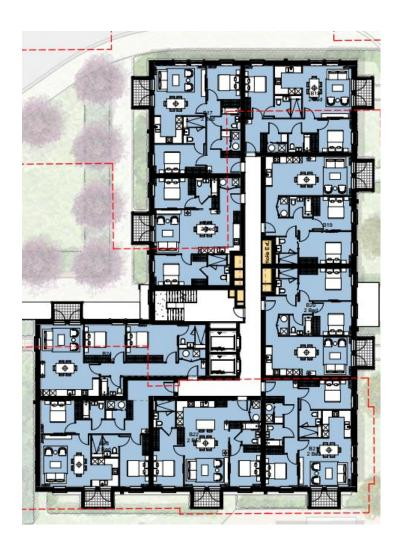


Proposed Ground Floor Block B



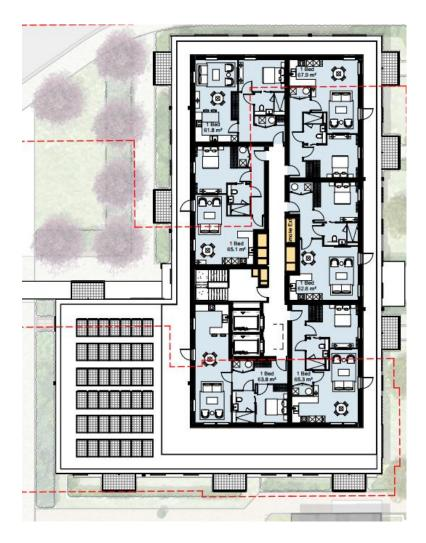
Proposed First and Second Floors Block B





Proposed Third and Fourth Floors Block B

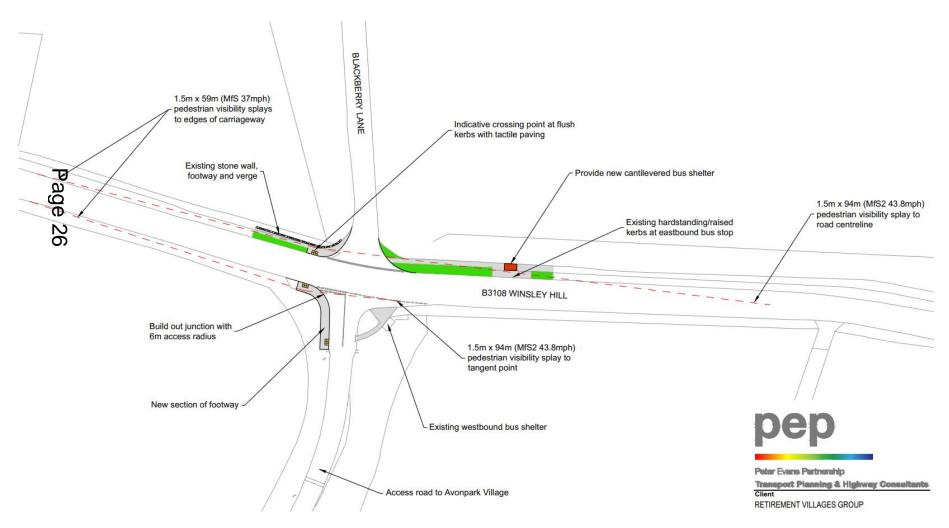




Proposed Landscape Plan



Highways – Proposed Improvements



Photorealistic image looking north towards refurbished Alexander Hall and Block A



Photorealistic image looking at rear (south) elevation of Block A



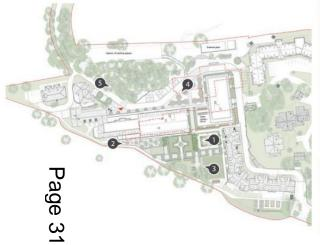
Photorealistic image looking West viewing south elevation of Block A and B



Photorealistic image looking South towards north elevations of Block A (right) and Block B (left)



Photorealistic images/ Proposed Views within Site















29

Building Demolition/ Construction Summary

Volume to be demolished

Alexander Heights – 9,443m3 Fountain Place/ Hillcrest House – 7,096m3 Total = 16,539m3

Volume to be constructed

Alexander Hall – 791m3 (total increase) Block A – 10,177m3

Block B - 14,283m3

Plant enclosure – 845m3

Battower (mitigation measure) – 21m3

Total = 26,117m3 (resulting in a 58% increase in volume)

Floorspace lost due to demolition (gross external)

Alexander Heights – 2,300m2 Fountain Place/ Hillcrest House – 2,020m2 Total = 4,320m2

Floorspace gained (gross external)

Alexander Hall (extending into existing loft space at third floor level) – 565m2

Building A - 3,820m2

Building B – 4,285m2

Total = 8,670m2 (resulting in a 99% increase in the overall floorspace (although it should be noted that the floorspace increase for Alexander Hall is due the conversion of the loft space to provide a third floor))

Green Belt 'Very Special Circumstances' Summary

Economic Benefits

- The development would provide approximately £493,000 in CIL payments
- there would be some short-term benefits during the construction phase of the development
- there would be employment opportunities for the new supporting services social Benefits
- the scheme would provide a net increase of 71 specialist care units for the elderly
- Highway improvements at the access

Environmental Benefits

- The development would provide a Biodiversity Net Gain that would result in a 33.07% increase in new habitat and 28.35% increase in hedgerow provision
- The scheme would also deliver 77 additional trees and new shrub planting, new hedgerows etc

Alexander Hall, Fountain Place/ Hilcrest House





Rear (South) Alexander Hall/ Deanery Walk



Page 35

Quarry Wall to rear of Site




Rear of Alexander Hall, Ornamental gardens and rear of Deanery Walk





Existing Views Throughout Site



Views of Site from Crowe Hill




View of Site from Freshford



Existing Views / Zoomed in Winter and Summer Views from Crowe Hill, Limpley Stoke







Existing Views / Zoomed in Winter and Summer Views from The Tyning, Freshford



EXISTING VILLER: Baseline View from The Tyning, Freshford looking towards the site (N.T.S @A3)



PROPOSED WINTER, ZOOMED IN: Photomontage View from The Tyning, Freshford looking towards the site - planting shown as year 15 (at scale@A:



PROPOSED SUMMER, ZOOMED IN: Photomontage View from The Tyning, Freshford looking towards the site - planting shown as year 15 (at scale@A3)

Existing Views / Zoomed in Winter and Summer Views from Winsley Hill Road (North of Site)



EXISTING WINTER Baseline View from Winsley Hill Road towards the site (N.T.S @A3)



PROPOSED WINTER, ZOOMED IN: Photomontage View from Winsley Hill Road towards the site - planting shown as year 15 (at scale@A3)



PROPOSED SUMMER, ZOOMED IN: Photomontage View from Winsley Hill Road towards the site - planting shown as year 15 (at scale@A3)

Isometric View – Proposed





Western Area Planning Committee

8 May 2024

This page is intentionally left blank